

Wharton State Forest

Visiting Vehicle Use Map





Wharton State Forest Overview

- 124,350 acres
- 800,000+ annual visitors
- 2 historic villages
- 9 campgrounds
- 1 swimming area
- 750 plant species





Timeline



Sept. 27, 2022: Wharton State Forest Visitor & Vehicle Use Survey Announced



Sept 27. - Nov. 11, 2022: Survey Open for Visitor Input



Feb. 8, 2023: Visitor & Vehicle Use Survey Results Presented



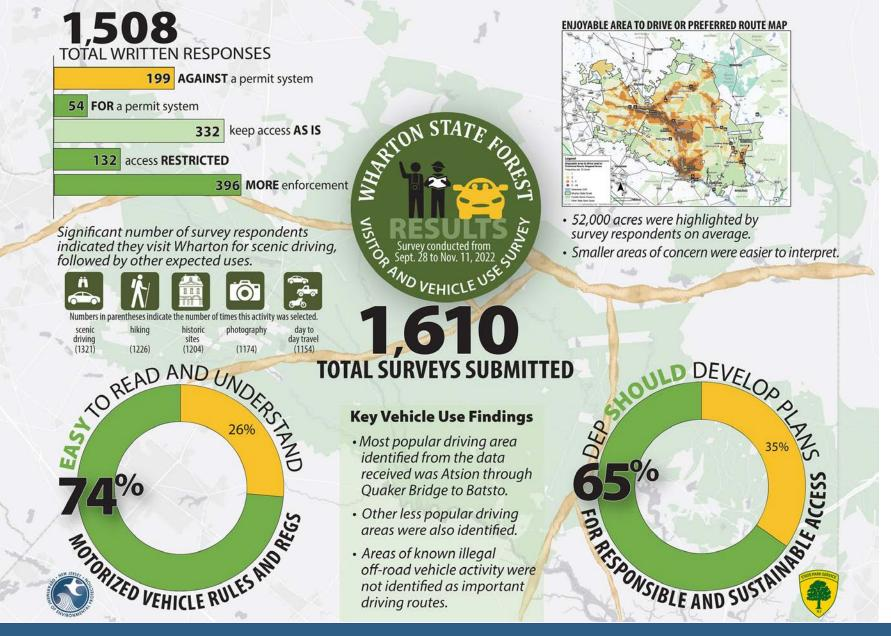
Feb. - Dec. 2023: Map Development aided by survey results and natural & historic resources



Jan. 24, 2024: Draft Visiting Vehicle Use Map Released









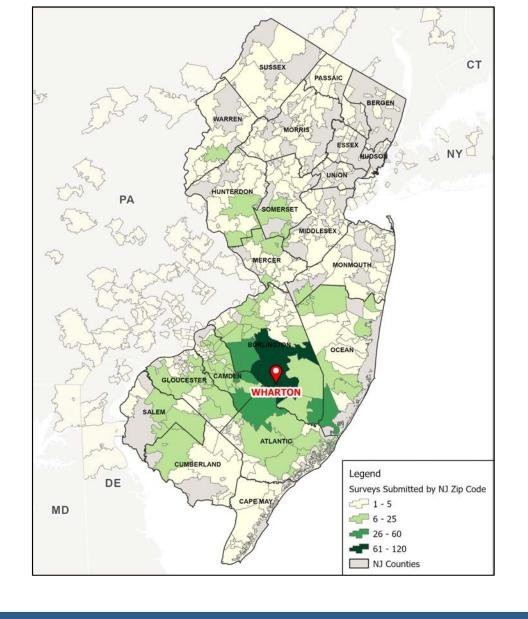


Survey Responses by Zip Code

- 301 Zip Codes in NJ
- Responses from every county in NJ
- Burlington County had the most responses, with 08088 being the most frequently used zip code.

Top 5 Zip Code Frequencies		
Zip Code	Municipalities	Frequency
08088	Indian Mills, Shamong, Southampton, Tabernacle, Vincentown	111
08055	Medford, Medford Lakes	58
08037	Ancora, Batsto, Braddock, Blue Anchor, Elm, Folsom, Hammonton, Mullica, Nesco, Rosedale, Sweetwater	56
08004	Atco, Waterford	48
08053	Evesboro, Evesham, Kresson, Marlton, Marlton Lakes, Pine Grove	31

Out of 1371 NJ Surveys





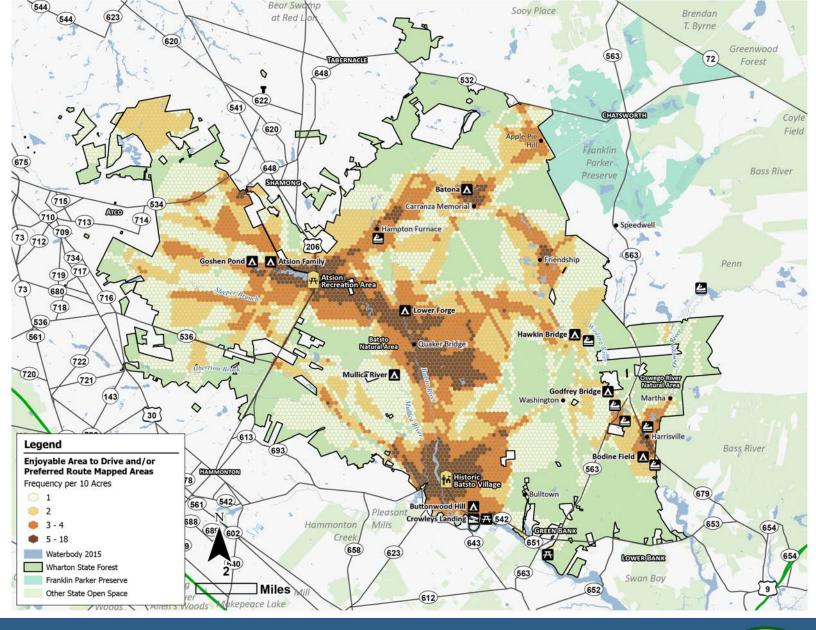


Enjoyable area to drive and/or preferred route (under 5,000 acres)

182 Areas Under 5,000 Acres

357 Areas Over 5,000 Acres

539 Total Areas



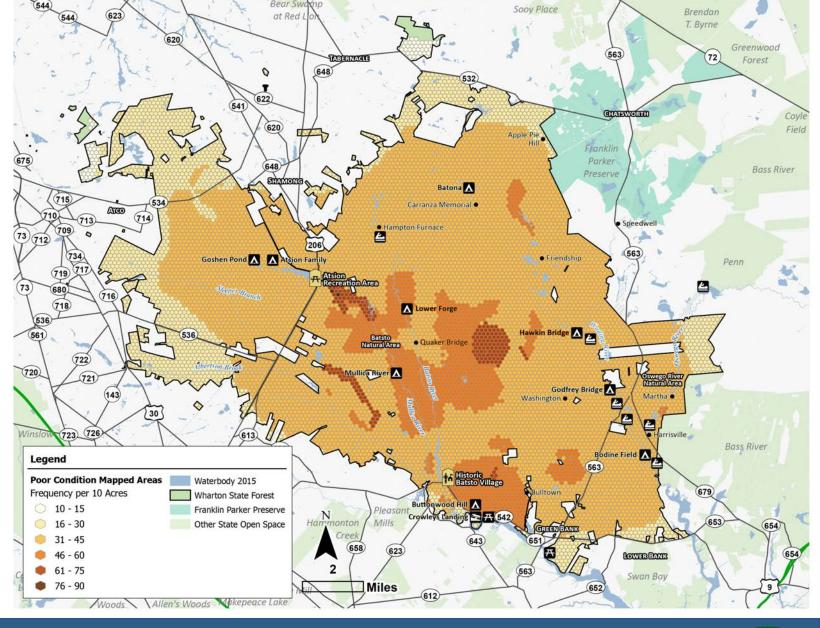




Poor condition (ex. road or facility conditions)

336 Total Areas

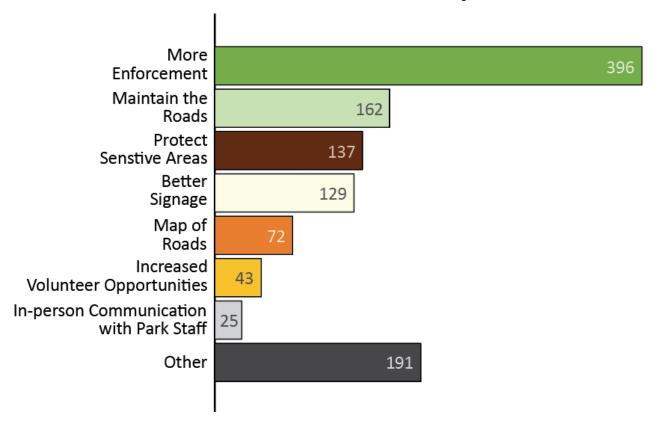
35 Areas Over 90,000 acres (Areas identifying all of Wharton)







Out of 1508 Written Responses



Other Suggestions:

- Barriers
- Better reporting option
- Designated ORV area/trails
- Increase fines
- Management committees
- More parking
- More horseback riding trails
- Public education
- Refund permit holders who obey rules
- Stakeholder engagement








Increased Fines

- In 2021, the State Attorney General's Office was successful in securing an increase in fines for illegal off-road vehicle use and damages.
- \$250 \$500 for a first offense
- \$500 \$1,000 for a second offense
- A minimum of \$1,000 for a third or subsequent offense
- If a violation results in damage to or destruction of natural resources, an additional fine of five times the cost of the damage may be assessed.

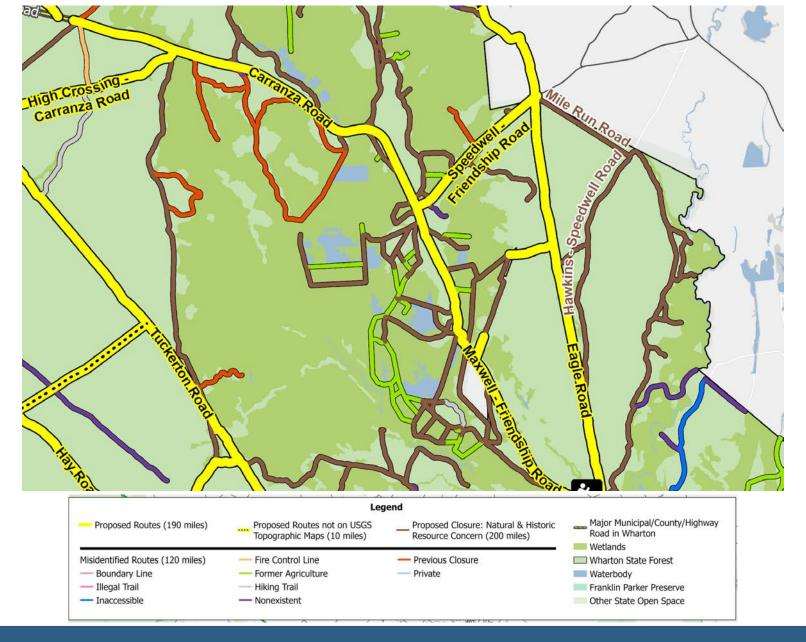






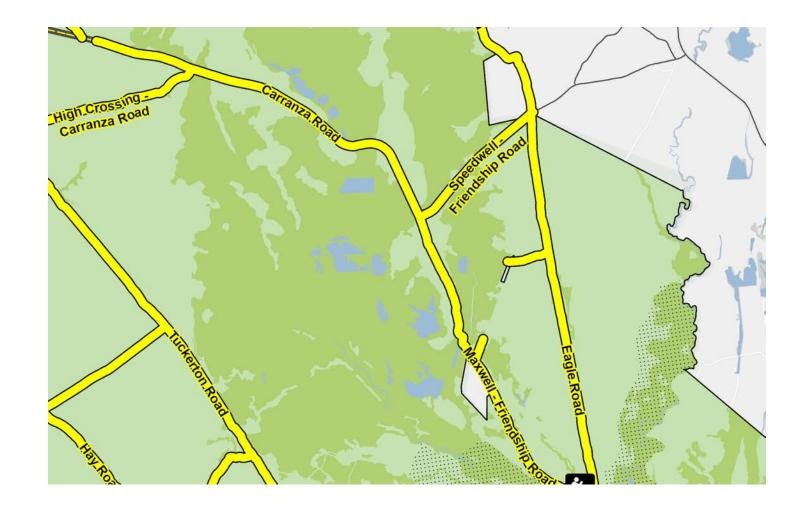






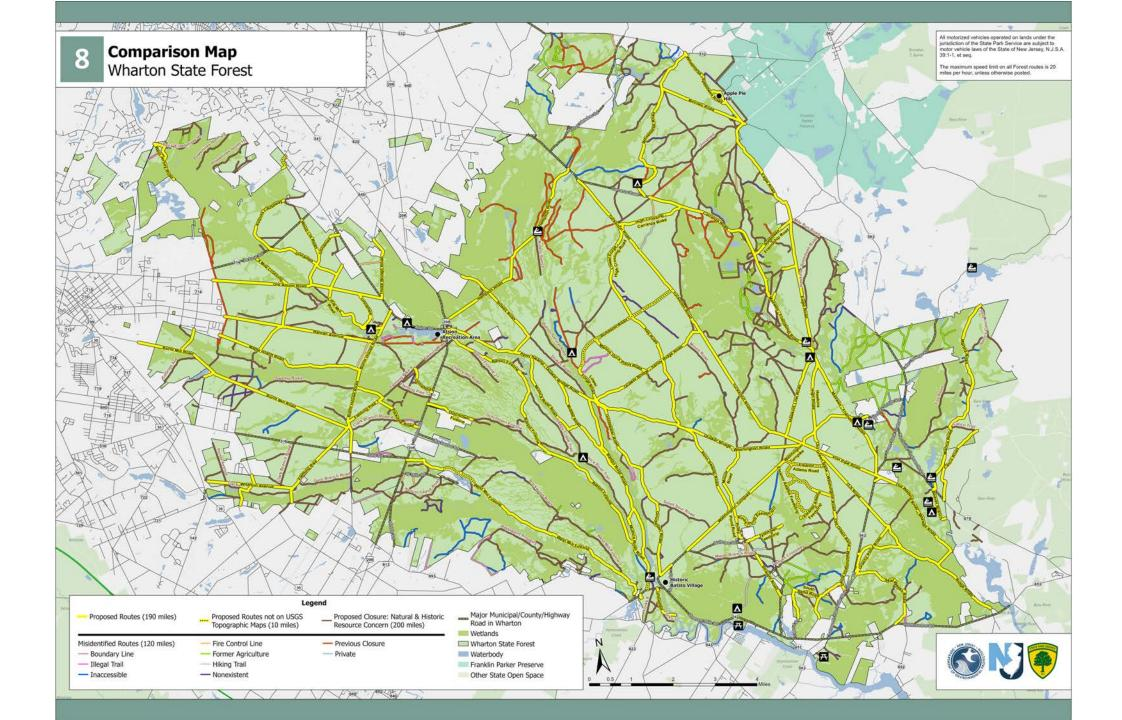


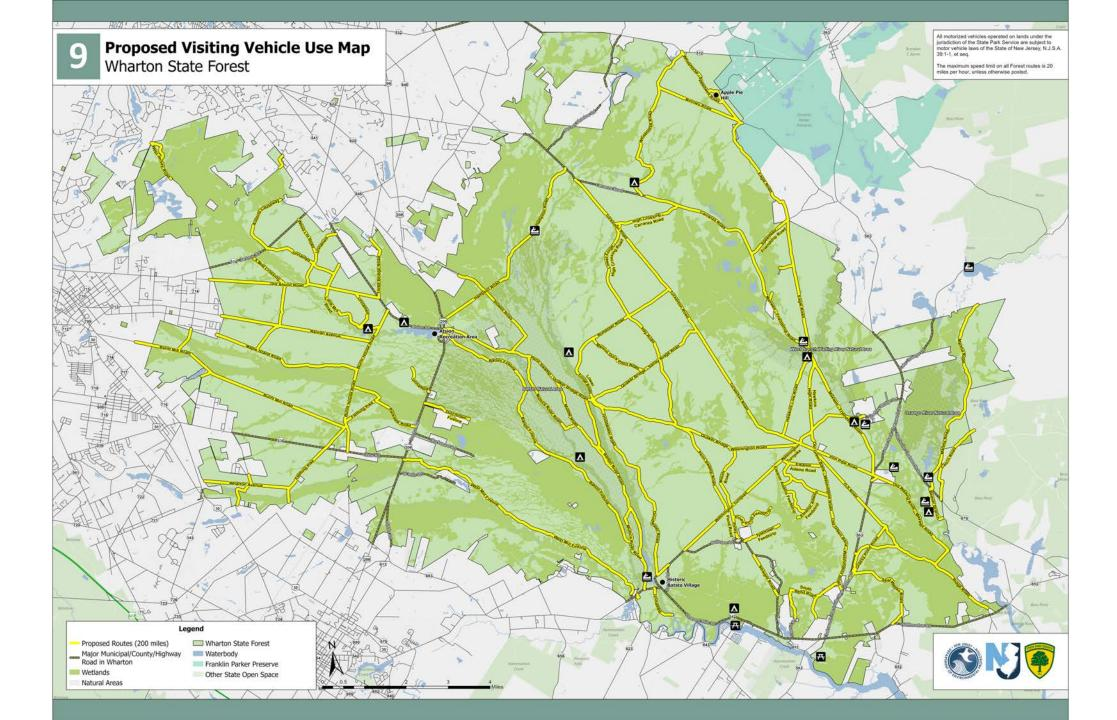

















VISITING VEHICLE USE OPEN HOUSE

The Visiting Vehicle Use Map, clearly delineates legal routes through the state forest where you can drive your street legal, registered and insured vehicle.



SCAN or VISIT njparksandforests.org/wharton to View & Comment on the Map

View and comment on the proposed Wharton Visiting Vehicle Use Map, along with several other maps that help outline the decision-making process.



njparksandforests.org/wharton